


Review of the Community Boundary And Electoral Arrangements Within The City And County of Cardiff DRAFT PROPOSALS – APPENDIX B

PROPOSAL NUMBER	PROPOSAL DESCRIPTION	COMMUNITIES AFFECTED
CR001	Gabalfa. Change of name of community from "Gabalfa" to "Gabalfa and Mynachdy". • See appendix C for further details.	GABALFA
CR002	 Pentwyn/Cyncoed Boundary Change. Consequential change to corresponding Cardiff Council electoral divisions. Move the north western corner boundary to follow the line of Nant Glandulas brook and the Golf Course boundary. Relocate all 12 properties in Pontfaen from Pentwyn community to Cyncoed community. See appendix F for further details. 	CYNCOED PENTWYN
CR003	 Creation of a new community of Ty-Gwyn Creation of a new community located to the North of the A48 dual carriageway. The new community is to be contained within the existing community boundary of Penylan. See appendix F for further details. 	PENYLAN
CR004	 Llanishen/Cyncoed Boundary Change. Consequential change to corresponding Cardiff Council electoral divisions. Move the boundary around Maberley Court such that all the properties of Maberley Court relocate from Llanishen to Cyncoed community. This proposal is linked to CR018 and CR019. See appendix C for further details. 	CYNCOED LLANISHEN





PROPOSAL NUMBER	PROPOSAL DESCRIPTION	COMMUNITIES AFFECTED
CR005	 Cyncoed/Pentwyn Boundary Change. Consequential change to corresponding Cardiff Council electoral divisions. Amend the community boundary around 18 – 21 Hollybush Heights so that all properties within Hollybush Heights are represented within the same community. See appendix F for further details. 	CYNCOED PENTWYN
CR006	 Creation of a new community of Llanedeyrn A new community located to the South of Parc Coed-y-Nant The new community is to be contained within the existing community boundary of Pentwyn See appendix F for further details. 	PENTWYN
CR007	 Creation of a new community of Cardiff Bay. Creation of a new community of "Cardiff Bay" located predominantly to the South of the A4232 from the River Ely to the Heliport. The new community is to span the existing communities of Butetown and Grangetown. See appendix D for further details. 	BUTETOWN GRANGETOWN
CR008	 Creation of a new community of Leckwith A new community located to the West of the main railway line and the Penarth/Barry railway line. The new community is to span the existing communities of Grangetown and Canton. See appendix D for further details. 	CANTON GRANGETOWN




Review of the Community Boundary And Electoral Arrangements Within The City And County of Cardiff DRAFT PROPOSALS –APPENDIX B

PROPOSAL NUMBER	PROPOSAL DESCRIPTION	COMMUNITIES AFFECTED
CR009	 Llanrumney/Rumney Boundary Change. Consequential change to corresponding Cardiff Council electoral divisions. Relocate a total of 37 properties in Newport Road from Llanrumney to Rumney to ensure that neighbouring properties on the same side of the street are represented in the same community. See appendix D for further details. 	LLANRUMNEY RUMNEY
CR010	 Trowbridge/Rumney Boundary Change. Consequential change to corresponding Cardiff Council electoral divisions. Move the boundary around Westbourne Court, Pwllmawr Court and The Avenue such that these properties relocate from Trowbridge to Rumney. See appendix D for further details. 	RUMNEY TROWBRIDGE
CR011	 St Fagans/Ely Boundary Change. Consequential change to corresponding Cardiff Council electoral divisions. Move all properties around Marguerites Way and its adjoining cul-de-sacs from St Fagans to Ely community. This proposal is linked to CR014 See appendix E for further details. 	ELY ST FAGANS
CR012	 Change of name of community. Change of name of community to "Rhiwbina with Pantmawr". See appendix C for further details. 	RHIWBINA



Review of the Community Boundary And Electoral Arrangements Within The City And County of Cardiff DRAFT PROPOSALS –APPENDIX B

PROPOSAL NUMBER	PROPOSAL DESCRIPTION	COMMUNITIES AFFECTED
CR013	 Splott. Creation of a new community of "Tremorfa". Create a new community bounded by the River Rhymney, South Wales main railway line, Splott branch railway line and the current Splott boundaries. See appendix D for further details. 	SPLOTT
CR014	 Ely/St Fagans. Creation of a new community of "Michaelston-super-Ely" A new community comprising the area South of the Cardiff mainline railway within the current community of St Fagans and the area West of Michaelston Road within the current community of Ely. This community will exclude the area covered under proposal CR011 unless CR011 is subsequently rejected. The new community will traverse the communities of Ely and St Fagans. See appendix E for further details. 	ELY ST FAGANS
CR015	 Llandaff/Fairwater/Canton Boundary Change. Consequential change to corresponding Cardiff Council electoral divisions. Move the boundary between these three communities from the railway line and Ely Road to Western Avenue and WaunGron Road See appendix E for further details. 	CANTON FAIRWATER LLANDAFF
CR016	 Creation of a new community of Pontcanna A new community located to the North of Cowbridge Road East. The new community is to be contained within the existing community boundary of Riverside. See appendix E for further details. 	RIVERSIDE






PROPOSAL NUMBER	PROPOSAL DESCRIPTION	COMMUNITIES AFFECTED
CR017	 Creation of a new community area of "Danescourt" A new community located to the North West of the railway line. The new community is to be contained within the existing community boundary of Llandaff. See appendix E for further details. 	LLANDAFF
CR018	 Llanishen/Lisvane Boundary Change. Consequential change to corresponding Cardiff Council electoral divisions. Move properties between the Rhymney Valley railway line and the reservoir to the community of Lisvane. Either A) relocate Lisvane and Llanishen reservoirs to Cyncoed community or B) relocate Llanishen reservoir to Cyncoed community and Lisvane reservoir to Lisvane community or C) relocate Lisvane and Llanishen reservoirs to Lisvane community Public opinion is being sought as to the preferred option. This proposal is linked to CR019 and CR004. See appendix C for further details. 	LISVANE LLANISHEN






PROPOSAL NUMBER	PROPOSAL DESCRIPTION	COMMUNITIES AFFECTED
CR019	 Llanishen/Cyncoed Boundary Change. Consequential change to corresponding Cardiff Council electoral divisions. Move properties between the Rhymney Valley railway line and the reservoir to the community of Cyncoed Either A) relocate Lisvane and Llanishen reservoirs to Cyncoed community or B) relocate Llanishen reservoir to Cyncoed community and Lisvane reservoir to Lisvane community or C) relocate Lisvane and Llanishen reservoirs to Lisvane community Public opinion is being sought as to the preferred option. This proposal is linked to CR018 and CR004. See appendix C for further details. 	CYNCOED LLANISHEN
CR020	 Lisvane/Llanishen Boundary Change. Consequential change to corresponding Cardiff Council electoral divisions. Change the boundary to relocate the identified properties around Caedelyn Court/Bryncoed to Llanishen community. See appendix C for further details. 	LISVANE LLANISHEN
CR021	 Creation of a new community of Thornhill. Creation of a new community of Thornhill located to the North of the Linear Park. If the draft proposal is subsequently withdrawn, Llanishen community is to be renamed "Llanishen and Thornhill". See appendix C for further details. 	LLANISHEN





PROPOSAL NUMBER	PROPOSAL DESCRIPTION			
CR001	Gabalfa. Change of name	ommunity from "Gabalfa" to "Gabalfa and Mynachdy". GABALFA		
MAP of PRO	MAP of PROPOSAL AREA: No			
Affected Stre	ets	Number of Properties		
All of existing community		All of existing community		
STATISTICS	Current (2013)	<u>'</u>		
Electorate	7,112			





PROPOSAL NUMBER	PROPOSAL DESCRIPTION		COMMUNITIES AFFECTED
MAP of PRO	Pentwyn/Cyncoed Bounda electoral divisions. • Move the north west Golf Course bounda Cyncoed community POSAL AREA: Map CR002	CYNCOED PENTWYN	
Affected Streets Number of Properties			
Pontfaen		12	
STATISTICS	Current (2013)	·	
Electorate	30		





PROPOSAL	PROPOSAL DESCRIPTION	COMMUNITIES
NUMBER		AFFECTED
CR003	Creation of a new community of Ty-Gwyn	PENYLAN
	 Creation of a new community located to the North of the A48 dual carriageway. 	
	 The new community is to be contained within the existing community boundary of Penylan. 	
	See appendix F for further details.	


MAP of PROPOSAL AREA: Map CR003

Affected Streets	Number of Properties	
Arnside Road	11	
Birchwood Lane	1	
Birchwood Road	762	
Borrowdale Close	10	
Brandreth Gardens	10	
Brandreth Road	98	
Bronwydd Avenue	59	
Carisbrooke Way	135	
Clarenden Road	19	
Clos Edno	7	
Clos Mair	8	
Clos Tecwyn	14	
Cyncoed Gardens	30	
Cyncoed Road	104	
Deepdale Close	12	
Dovedale Close	15	
Dynevor Road	5	
Egremont Road	46	
Elder Wood Close	11	



Review of the Community Boundary And Electoral Arrangements Within The City And County of Cardiff DRAFT PROPOSALS –APPENDIX B


Ennerdale Close	22
Eskdale Close	20
Ffordd Bodlyn	18
Ffordd Cwellyn	47
Grafton Close	51
Greenlawns	10
Grisedale Close	14
King Wood Close	20
Lady Mary Road	56
Lake Road East	53
Langdale Close	12
Llanedeyrn Close	19
Llanedeyrn Road	154
Llwyn y Grant Place	14
Llwyn y Grant Road	69
Llwyn y Grant Terrace	19
Lonsdale Road	22
Lothian Crescent	25
Maryport Road	22
Mitredale Close	12
Oak Wood Avenue	94
Ormonde Close	15
Patterdale Close	11
Pen y Lan Road	2
Penylan Oval	10
Pen y Lan Terrace	33
Pine Wood Crescent	40
Queensberry Road	19
Queenwood	44
Queenwood Close	16





Roundwood Close	22	
Ty Gwyn Avenue	12	
Ty Gwyn Crescent	28	
Ty Gwyn Road	218	
Wasdale Close	11	
Well Wood Close	20	

STATISTICS	Current (2013)
Electorate	4,111






PROPOSAL NUMBER	PROPOSAL DESCRIPTIO		COMMUNITIES AFFECTED
CR004 MAP of PROI	 Llanishen/Cyncoed Boundary Change. Consequential change to corresponding Cardiff Council electoral divisions. Move the boundary around Maberley Court such that all the properties of Maberley Court relocate from Llanishen to Cyncoed community. This proposal is linked to CR018 and CR019. OPOSAL AREA: Map CR004		CYNCOED LLANISHEN
Affected Stre	ets	Number of Properties	
Maberley Cou	ırt	24	
STATISTICS	Current (2013)		
Electorate	22		






PROPOSAL NUMBER	PROPO	SAL DESCRIPTION	V		COMMUNITIES AFFECTED
CR005	Cyncoed/Pentwyn Boundary Change. Amend the community boundary around 18 – 21 Hollybush Heights so that all properties within Hollybush Heights are represented within the same community.		CYNCOED PENTWYN		
MAP of PROPOSAL AREA: Map CR005					
Affected Stre	Affected Streets Number of Properties				
Hollybush Hei	ights			4	
STATISTICS		Current (2013)			
Electorate		5			






PROPOSAL NUMBER	PROPOSAL DESCRIPTION		COMMUNITIES
CR006	Creation of a new community of Llanedeyrn		PENTWYN
	 A new community located to the South of Parc Coed-y-Nant The new community is to be contained within the existing community boundary of Pentwyn 		yn
MAP of PRO	POSAL AREA: Map CR024		
Affected Stre	eets	Number of Properties	
Ael-Y-Bryn		192	
Awel Mor		96	
Bryn-Y-Nant		107	
Brynfedw		307	
Chapel Wood		359	
Circle Way Ea	ast	1	
Coed Ederyn		220	
Coed-Y-Gores	S	500	
Glenwood		176	
Hillrise		232	
Llanederyn D	rive	1	
Maelfa		46	
Pennsylvania		435	
Round Wood		133	
Springwood		209	
St Philip Evan	ns Close	26	
Wern Goch		129	
Wellwood		145	






STATISTICS	Current (2013)
Electorate	5,574





PROPOSAL NUMBER	PROPOSAL DESCRIPTION	COMMUNITIES AFFECTED
CR007	 Creation of a new community of Cardiff Bay. Creation of a new community of "Cardiff Bay" located predominantly to the South of the A4232 from the River Ely to the Heliport. The new community is to span the existing communities of Butetown and Grangetown. 	BUTETOWN GRANGETOWN
MAP of PROPOSAL AREA: Map CR007		

Affected Streets – Cardiff Bay Community	Number of Properties	
Adelaide Street	11	
Adventurers Quay	226	
Britannia Quay	1	
Burford Gardens	60	
Burt Place	8	
Burt Street	82	
Bute Crescent	106	
Bute Esplanade	7	
Clarence Embankment	44	
Clarence Place	14	
Clarence Road	33	
Dudley Street	19	
East Beach Jetty	3	
Eleanor Place	51	
Falcon Drive	608	
Ferry Court	734	
Ferry Road Watermark	60	





Grangemoor Court	89	
Harrowby Place	14	
Harrowby Street	57	
Havannah Street	108	
Hunter Street	78	
Louisa Place	76	
Mermaid Quay	1	
Pomeroy Street	94	
Stuart Street	16	
Watkiss Way	484	
Windsor Esplanade	67	
Windsor Terrace	5	

STATISTICS	Current (2013)
Electorate –Cardiff Bay	3,819






PROPOSAL	PROPOSAL DESCRIPTION	COMMUNITIES
NUMBER		AFFECTED
CR008	Creation of a new community of Leckwith	CANTON
	 A new community located to the West of the main railway line and the Penarth/Barry railway line. 	GRANGETOWN
	The new community is to span the existing communities of Grangetown and Canton.	

MAP of PROPOSAL AREA: Map CR008


Affected Streets	Number of Properties	
Amyas Close	15	
Arundel Place	58	
Bartley Wilson Way	142	
Bessborough Drive	59	
Bessemer Road	3	
Blaise Place	75	
Burges Place	31	
Clos Parc Morgannwg	3	
Dunraven Road	31	
Eddystone Close	29	
Faber Way	18	
Fonthill Place	36	
Ffordd Fred Keenor	2	
Hansom Place	11	
Hartley Place	24	
Langham Way	26	





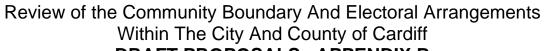
Leckwith Close	26	
Newton Road	16	
Osborne Square	30	
Penarth Road	4	
Powderham Drive	101	
Shelburn Close	19	
Sloper Road	64	
St Donats Road	51	
Virgil Street	46	
Walton Place	22	
Waterford Close	14	
Waterhouse Drive	25	
Wynnstay Close	24	

STATISTICS	Current (2013)
Electorate	1,646






PROPOSAL NUMBER	PROPOSAL DESCRIPTION	COMMUNITIES AFFECTED	
CR009			
Affected Stre	ets	Number of Properties	
Newport Road	d	37	
STATISTICS	Current (2013)	<u> </u>	
Electorate	62		






PROPOSAL NUMBER	PROPOSAL DESCRIPTION		COMMUNITIES AFFECTED
CR010	Trowbridge/Rumney Boundary Change. Consequential change to corresponding Cardiff Council electoral divisions. Move the boundary around Westbourne Court, Pwllmawr Court and The Avenue such that these properties relocate from Trowbridge to Rumney.		RUMNEY TROWBRIDGE
MAP of PROI	POSAL AREA: Map CR010	Number of Properties	
New Road (W	/estbourne Court)	17	
Pwllmawr Cot	,	2	
Pwllmawr Cou	urt	4	
The Avenue		10	
STATISTICS	Current (2013)		

STATISTICS	Current (2013)
Electorate	50





PROPOSAL NUMBER	PROPOSAL DESCRIPTIO	N	COMMUNITIES AFFECTED	
CR011	St Fagans/Ely Boundary Change. Consequential change to corresponding Cardiff Council electoral divisions. • Move all properties around Marguerites Way and its adjoining cul-de-sacs from St Fagans to Ely community.			
Affected Stre	POSAL AREA: Map CR011	Number of Properties		
Butterbur Pla		12		
Celandine R		5	5	
Crosswells V	Vay	23	23	
Fescue Place		13	13	
Marguerites	Way	78		
Ramsons Wa	ay	41		
Vervain Close		29		
Whinberry W	/ay	43		
Yarrow Close	e	31		
STATISTICS Electorate	Current (2013) 498			





PROPOSAL NUMBER	PROPOSAL DESCRIPTIO	N COMMUNITIES AFFECTED		
CR012	Change of name of commChange of name of	unity. community to "Rhiwbina with Pantmawr".		
MAP of PROI	MAP of PROPOSAL AREA: No			
Affected Stre	Streets Number of Properties			
All of existing	community	All of existing community		
STATISTICS	Current (2013)	·		
Electorate	9,315			





PROPOSAL NUMBER	PROPOSAL DESCRIPTION	COMMUNITIES AFFECTED
CR013	 Splott. Creation of a new community of "Tremorfa". Create a new community bounded by the River Rhymney, South Wales main railway line, Splott branch railway line and the current Splott boundaries. 	SPLOTT


MAP of PROPOSAL AREA: Map CR013

Affected Streets	Number of Properties
Avonmuir Road	12
Baden Road	14
Beaufort Square	137
Beckgrove Close	49
Bisley Close	17
Bronwydd Road	16
Cadman Close	40
Cairnmuir Road	23
Clos Avro	34
Clos Hector	41
Clydesmuir Road	156
Cwrt Boston	50
Cwrt Coles	23
Craigmuir Road	53
Dalmuir Road	43
Deesmuir Road	98
De Bawdrip Road	55
De Havilland Road	29



Review of the Community Boundary And Electoral Arrangements Within The City And County of Cardiff DRAFT PROPOSALS –APPENDIX B

Dunsmuir Road	50	
Gallamuir Road	14	
Glanmuir Road	36	
Glan Rhymni	79	
Greenbay Road	51	
Halifax Close	11	
Handley Road	72	
Hart Place	19	
Hawker Close	17	
Heol Layard	13	
Hind Close	55	
Kenmuir Road	42	
Kenyon Road	25	
Madoc Road	105	
Meirion Place	97	
Mercia Road	100	
Meredith Road	55	
Mervyn Road	30	
Mona Place	31	
Muirton Road	68	
Page Drive	55	
Pallot Way	10	
Pengam Road	23	
Rover Way	21	
Runway Road	36	
Skaithmuir Road	86	
Skelmuir Road	49	





Stenhousemuir Place	67
Sterling Close	8
Storrar Place	6
Storrar Road	40
Taymuir Road	53
Tweedsmuir Road	169
Westland Close	21
Whitaker Road	76
Whitmuir Road	40
Willows Avenue	82

STATISTICS	Current (2013)
Electorate	4,262





PROPOSAL	PROPOSAL DESCRIPTION	COMMUNITIES
NUMBER		AFFECTED
CR014	Ely/St Fagans. Creation of a new community of "Michaelston-super-Ely"	ELY
	 A new community comprising the area South of the Cardiff mainline railway within the current community of St Fagans and the area West of Michaelston Road within the current community of Ely. This community will exclude the area covered under proposal CR011. The new community will traverse the communities of Ely and St Fagans. 	ST FAGANS


MAP of PROPOSAL AREA: Map CR014

Affected Streets	Number of Properties
Barnwood Crescent	27
Caebach Close	14
Caenewydd Close	32
Clos-Y-Cwarra	45
Clos-Y-Gof	12
Coed Arhyd	49
Coedriglan Drive	125
Cresta Grove	5
Cwrt Y Cadno	23
Deepdene Close	17
Deepfield Close	19
Deepwood Close	25
Denison Way	48
Drope Road	18
Falconwood Drive	53



Review of the Community Boundary And Electoral Arrangements Within The City And County of Cardiff DRAFT PROPOSALS –APPENDIX B

Ffordd-Y-Barcer	18
Goodwood Close	19
Hampstead Walk	9
Jestyn Close	50
Llangybi Close	6
Llanover Road	88
Longreach Close	19
Mansell Avenue	26
Michaelston Road	88
Nant Yr Arthur	7
Nant-Yr-Ely	12
Nant Y Dowlais	14
Nany-Y-Drope	29
Nant Y Pepra	9
Nant Y Plac	17
Nant Y Rhos	22
Panteg Close	27
Patreane Way	49
Penmaen Walk	53
Persondy Lane	4
Pontrilas Close	23
Rhiwderyn Close	12
Royde Close	22
Swallowhurst Close	19
Traherne Drive	75





STATISTICS	Current (2013)
Electorate	2,407





PROPOSAL	PROPOSAL DESCRIPTION	COMMUNITIE
NUMBER		AFFECTED
CR015	Llandaff/Fairwater/Canton Boundary Change. Consequential change to corresponding Cardiff	CANTON
	Council electoral divisions.	FAIRWATER


• Move the boundary between these three communities from the railway line and Ely Road to Western Avenue and WaunGron Road

FAIRWATER LLANDAFF

MAP of PROPOSAL AREA: Map CR015


Affected Streets	Number of Properties
Waungron Road (Recycling Refuse Site & 1-21 Annexe)	35
Western Avenue Court	4
Lloyd Avenue	22
Ely Road (112 – 136)	28

STATISTICS	Current (2013)
Electorate	50






PROPOSAL NUMBER	PROPOSAL DESCRIPTION		COMMUNITIES AFFECTED	
CR016	 Creation of a new community of Pontcan A new community located to the Nor The new community is to be contained 		RIVERSIDE Riverside.	
MAP of PRO	POSAL AREA: Map CR016		<u> </u>	
Affected Stre	ets	Number of Properties		
Beacon Street		14		
Berthwin Street	t	22		
Bloom Street		20		
Cathedral Road	d	531		
Conway Road		188		
Denbigh Street		13		
Dogo Street 29				
Dyfrig Street		31		
Fairleigh Road		84	84	
Fields Park Roa	ad	125	125	
Gileston Road		25	25	
Glynne Street		56	56	
Gray Street		18		
Hamilton Stree	t	111		
Heol Wilf Wooll	er	18		
lestyn Street		13		
lestynian Aven	ue	7		
Kings Road		258		






Kyveilog Street	20
Llandaff Road	180
Llanfair Road	109
Maldwyn Street	17
Meadow Street	22
Mortimer Road	81
Orchard Place	32
Penhill Road	76
Pitman Lane	3
Pitman Street	28
Plasturton Avenue	113
Plasturton Gardens	48
Plasturton Place	6
Pontcanna Fields	2
Pontcanna Place	23
Pontcanna Street	50
Romilly Crescent	80
Ryder Street	90
Severn Grove	228
Severn Road	97
Sneyd Street	16
Sophia Walk	24
Springfield Place	58
Talbot Place	5
Talbot Street	61
Teilo Street	33
Turberville Place	25





William Street	7
Wyndham Crescent	95
Wyndham Road	84


STATISTICS Current (2013)	
Electorate	4.855





PROPOSAL NUMBER	PROPOSAL DESCRIPTION	COMMUNITIES AFFECTED
CR017	 Creation of a new community area of "Danescourt" A new community located to the North West of the railway line. The new community is to be contained within the existing community boundary of Llandaff. 	LLANDAFF
MAP of PROPOSAL AREA: Map CR017		

Affected Streets	Number of Properties
Allan Durst Close	26
Baldwin Close	21
Beale Close	83
Blethin Close	54
Bruce Knight Close	12
Buckley Close	61
Burne Jones Close	38
Cadoc Place	1
Danescourt Way	26
De Braose Close	70
Douglas Close	24
Edward Clarke Close	49
Epstein Close	15
Glyn Simon Close	41
Godwin Close	12
Heol Aradur	39
Heol Seddon	59
Heol Urban	62





Herbert March Close	62
Holgate Close	26
Hughes Close	11
Jasper Close	19
Jevan Close	15
John Morgan Close	21
Lynch Blosse Close	20
Marshall Close	16
Mathew Walk	54
Mylo Griffiths Close	27
Nicholson Webb Close	62
Ollivant Close	15
Pace Close	23
Peckham Close	29
Piper Close	16
Pritchard Close	18
Rachel Close	3
Richard Lewis Close	40
Roper Close	6
Rossette Close	10
Sumney Close	8
Timothy Rees Close	77
Ty Parc Close	6
Woolmer Close	5
Wyon Close	9

STATISTICS Current (2013)
Electorate 2,444





PROPOSAL NUMBER	PROPOSAL DESCRIPTION	COMMUNITIES AFFECTED
CR018	Llanishen/Lisvane Boundary Change. Consequential change to corresponding Cardiff Council electoral divisions.	LISVANE LLANISHEN
	 Move properties between the Rhymney Valley railway line and the reservoir to the community of Lisvane. Either 	
	 A) relocate Lisvane and Llanishen reservoirs to Cyncoed community or B) relocate Llanishen reservoir to Cyncoed community and Lisvane reservoir to Lisvane community or 	
	 C) relocate Lisvane and Llanishen reservoirs to Lisvane community Public opinion is being sought as to the preferred option. This proposal is linked to CR019 and CR004. 	

MAP of PROPOSAL AREA: Map CR018/19A and map CR018/19B and map CR018/19C

Affected Streets	Number of Properties
East Rise	13
Lisvane Road inc. Marion Court and Woodside Court	103
Mill Close	31
Mill Road	27
Millgate	6
North Rise	38
South Rise	77
The Rise	34
West Rise	31

STATISTICS	Current (2013)
Electorate	675





PROPOSAL NUMBER	PROPOSAL DESCRIPTION		COMMUNITIES AFFECTED
CR019	Llanishen/Cyncoed Boundary Change. Consequential change to corresponding Cardiff Council electoral divisions. • Move properties between the Rhymney Valley railway line and the reservoir to the community of Cyncoed • Either • A) relocate Lisvane and Llanishen reservoirs to Cyncoed community or • B) relocate Llanishen reservoir to Cyncoed community and Lisvane reservoir to Lisvane community or • C) relocate Lisvane and Llanishen reservoirs to Lisvane community • Public opinion is being sought as to the preferred option. • This proposal is linked to CR018 and CR004.		CYNCOED LLANISHEN
MAP of PRO	POSAL AREA: Map CR018/19A and map CR018/19B an ets	d map CR018/19C Number of Properties	
Rheidol Close			
Towy Road	12		
Elan Road	d 20		
Solva Avenue	Avenue 33		
Fidlas Road		166	


17

18

STATISTICS	Current (2013)
Electorate	491

Ewenny Road


Usk Road





PROPOSAL NUMBER	PROPOSAL DESCRIPTION		COMMUNITIES AFFECTED
CR020	 Lisvane/Llanishen Boundary Change. Consequential change to corresponding Cardiff Council electoral divisions. Change the boundary to relocate the identified properties around Caedelyn Court/Bryncoed to Llanishen community. 		LISVANE LLANISHEN
MAP of PRO	MAP of PROPOSAL AREA: Map CR020		
Affected Stre	ets	Number of Properties	
Caedelyn Cour	t	18	
Bryncoed	Bryncoed 8		
Holmes View		1	
Cotswold	Cotswold 1		
The Rangers B	ungalow	1	
Old Cottage			
	Cherry Orchard Cottage 1		
	Haul Fryn Cottage 1		
Felindre Fach		1	
CTATICTICS	C		

STATISTICS	Current (2013)
Electorate	37






	AFFECTED
 Creation of a new community of Thornhill. Creation of a new community of Thornhill located to the North of the Linear Park. If the draft proposal is subsequently withdrawn, Llanishen community is to be renamed "Llanishen and Thornhill". 	LLANISHEN
	If the draft proposal is subsequently withdrawn, Llanishen community is to be renamed

Affected Streets **Number of Properties** Aldwych Close 16 Alwen Drive 23 Amberheart Drive 27 Apollo Close 13 Astoria Close 31 Angelica Way 34 Avonridge 46 Bankside Close 12 Bedavere Close 32 Belgrave Close 3 Bramblewood Close 9 Brambling Drive 10 Brenig Close 17 Brianne Drive 17 Briarmeadow Drive 33 Bron Felen 10 Brookvale Drive 29



Review of the Community Boundary And Electoral Arrangements Within The City And County of Cardiff DRAFT PROPOSALS –APPENDIX B

Brookview Close	8
Bryn Glas	37
Cae Garw	24
Camelot Way	51
Cantref Close	18
Carlton Close	28
Cavendish Close	64
Cefn Onn Meadows	50
Charlock Close	40
Cheriton Drive	69
Cherrydown Close	20
Cherrywood Close	33
Clos Rhiannon	17
Clos Y Dryw	24
Clos Y Fran	15
Clos Y Gwadd	8
Clos Y Gwalch	18
Clos Y Hebog	27
Clos Y Blaidd	24
Clos Y Broch	14
Clos Y Carlwm	30
Clos Y Ceinach	8
Clos Y Draenog	12
Clos Y Dyfrgi	19
Clos Y Wiwer	30
Clos Yr Alarch	15
Clos Yr Eos	6





Cottage Close 9 Crawley Close 7 Dan Y Mynydd 5 Derwent Close 6 Dombey Close 14 Drury Close 29 Elaine Close 12 Excalibur Drive 1 Fairacre Close 21 Fairthorn Close 12 Galahad Close 37 Gareth Close 39 Garrick Drive 55 Gawain Close 7 Geraint Close 18 Gladeside Close 13 Glenmount Way 23 Gowan Court 11 Guenever Close 55 Havenwood Drive 33 Heol Hir 34 Heol Hir 34 Heol Y Gadno 114 Heol Y Cadno 114 Heol Y Cadno 114		
Crawley Close 7 Dan Y Mynydd 5 Derwent Close 6 Dombey Close 14 Drury Close 29 Elaine Close 12 Excalibur Drive 1 Fairacre Close 21 Fairthorn Close 12 Galahad Close 37 Galahad Close 37 Gareth Close 39 Garrick Drive 55 Gawain Close 7 Geraint Close 18 Gladeside Close 13 Glenmount Way 23 Gown Court 11 Guenever Close 55 Havenwood Drive 33 Heol Hir 34 Heol Hir 34 Heol Y Gadno 114 Heol Y Cadno 114 Heol Y Carw 22	Copperfield Drive	44
Dan Y Mynydd 5 Derwent Close 6 Dombey Close 14 Drury Close 29 Elaine Close 12 Excalibur Drive 1 Fairacre Close 21 Fairthorn Close 12 Galahad Close 37 Gareth Close 39 Garrick Drive 55 Gawain Close 7 Geraint Close 18 Gladeside Close 13 Glenmount Way 23 Gowan Court 11 Guenever Close 55 Havenwood Drive 33 Heol Hir 34 Heol Hir 34 Heol Y Barcud 50 Heol Y Cadno 114 Heol Y Cadno 114		
Derwent Close 6 Dombey Close 14 Drury Close 29 Elaine Close 12 Excalibur Drive 1 Fairacre Close 21 Fairthorn Close 12 Galahad Close 37 Gareth Close 39 Garrick Drive 55 Gawain Close 7 Geraint Close 18 Gladeside Close 13 Glenmount Way 23 Gowan Court 11 Guenever Close 55 Havenwood Drive 33 Heol Hir 34 Heol Llinos 76 Heol Y Barcud 50 Heol Y Cadno 114 Heol Y Cadno 114		
Dombey Close		5
Drury Close 29 Elaine Close 12 Excalibur Drive 1 Fairracre Close 21 Fairthorn Close 12 Galahad Close 37 Gareth Close 39 Garrick Drive 55 Gawain Close 7 Geraint Close 18 Gladeside Close 13 Glenmount Way 23 Gowan Court 11 Guenever Close 55 Havenwood Drive 33 Heol Hir 34 Heol Llinos 76 Heol Y Barcud 50 Heol Y Cadno 114 Heol Y Carw 22		6
Elaine Close 12 Excalibur Drive 1 Fairracre Close 21 Fairthorn Close 12 Galahad Close 37 Gareth Close 39 Garrick Drive 55 Gawain Close 7 Geraint Close 18 Gladeside Close 13 Gladeside Close 13 Glenmount Way 23 Gowan Court 11 Guenever Close 55 Havenwood Drive 33 Heol Hir 34 Heol Llinos 76 Heol Y Barcud 50 Heol Y Cadno 114 Heol Y Carw 22		14
Excalibur Drive 1 Fairacre Close 21 Fairthorn Close 12 Galahad Close 37 Gareth Close 39 Garrick Drive 55 Gawain Close 7 Geraint Close 18 Gladeside Close 18 Gladeside Close 13 Glenmount Way 23 Gowan Court 11 Guenever Close 55 Havenwood Drive 33 Heol Hir 34 Heol Y Carw 22 Heol Y Carw 22 Havenwood Drive 50 Havenwood Drive 50 Havenwood 50 Have		29
Fairacre Close 21 Fairthorn Close 12 Galahad Close 37 Gareth Close 39 Garrick Drive 55 Gawain Close 7 Geraint Close 18 Gladeside Close 13 Glenmount Way 23 Gowan Court 11 Guenever Close 55 Havenwood Drive 33 Heol Hir 34 Heol Llinos 76 Heol Y Barcud 50 Heol Y Cadno 114 Heol Y Carw 22	Elaine Close	12
Fairthorn Close 12 Galahad Close 37 Gareth Close 39 Garrick Drive 55 Gawain Close 7 Geraint Close 18 Gladeside Close 13 Glenmount Way 23 Gowan Court 11 Guenever Close 55 Havenwood Drive 33 Heol Hir 34 Heol Llinos 76 Heol Y Barcud 50 Heol Y Cadno 114 Heol Y Carw 22	Excalibur Drive	1
Galahad Close 37 Gareth Close 39 Garrick Drive 55 Gawain Close 7 Geraint Close 18 Gladeside Close 13 Glenmount Way 23 Gowan Court 11 Guenever Close 55 Havenwood Drive 33 Heol Hir 34 Heol Llinos 76 Heol Y Barcud 50 Heol Y Cadno 114 Heol Y Carw 22	Fairacre Close	21
Gareth Close 39 Garrick Drive 55 Gawain Close 7 Geraint Close 18 Gladeside Close 13 Glenmount Way 23 Gowan Court 11 Guenever Close 55 Havenwood Drive 33 Heol Hir 34 Heol Llinos 76 Heol Y Barcud 50 Heol Y Cadno 114 Heol Y Carw 22	Fairthorn Close	12
Garrick Drive 55 Gawain Close 7 Geraint Close 18 Gladeside Close 13 Glenmount Way 23 Gowan Court 11 Guenever Close 55 Havenwood Drive 33 Heol Hir 34 Heol Llinos 76 Heol Y Barcud 50 Heol Y Cadno 114 Heol Y Carw 22	Galahad Close	37
Gawain Close 7 Geraint Close 18 Gladeside Close 13 Glenmount Way 23 Gowan Court 11 Guenever Close 55 Havenwood Drive 33 Heol Hir 34 Heol Llinos 76 Heol Y Barcud 50 Heol Y Cadno 114 Heol Y Carw 22	Gareth Close	39
Geraint Close 18 Gladeside Close 13 Glenmount Way 23 Gowan Court 11 Guenever Close 55 Havenwood Drive 33 Heol Hir 34 Heol Llinos 76 Heol Y Barcud 50 Heol Y Cadno 114 Heol Y Carw 22	Garrick Drive	55
Gladeside Close 13 Glenmount Way 23 Gowan Court 11 Guenever Close 55 Havenwood Drive 33 Heol Hir 34 Heol Llinos 76 Heol Y Barcud 50 Heol Y Cadno 114 Heol Y Carw 22	Gawain Close	7
Glenmount Way 23 Gowan Court 11 Guenever Close 55 Havenwood Drive 33 Heol Hir 34 Heol Llinos 76 Heol Y Barcud 50 Heol Y Cadno 114 Heol Y Carw 22	Geraint Close	18
Gowan Court 11 Guenever Close 55 Havenwood Drive 33 Heol Hir 34 Heol Llinos 76 Heol Y Barcud 50 Heol Y Cadno 114 Heol Y Carw 22	Gladeside Close	13
Guenever Close 55 Havenwood Drive 33 Heol Hir 34 Heol Llinos 76 Heol Y Barcud 50 Heol Y Cadno 114 Heol Y Carw 22	Glenmount Way	23
Havenwood Drive 33 Heol Hir 34 Heol Llinos 76 Heol Y Barcud 50 Heol Y Cadno 114 Heol Y Carw 22	Gowan Court	11
Heol Hir 34 Heol Llinos 76 Heol Y Barcud 50 Heol Y Cadno 114 Heol Y Carw 22	Guenever Close	55
Heol Llinos 76 Heol Y Barcud 50 Heol Y Cadno 114 Heol Y Carw 22	Havenwood Drive	33
Heol Y Barcud 50 Heol Y Cadno 114 Heol Y Carw 22	Heol Hir	34
Heol Y Cadno 114 Heol Y Carw 22	Heol Llinos	76
Heol Y Carw 22	Heol Y Barcud	50
Heol Y Carw 22	Heol Y Cadno	114
	Heol Y Carw	
Heol Peredur 22	Heol Peredur	22



Review of the Community Boundary And Electoral Arrangements Within The City And County of Cardiff DRAFT PROPOSALS –APPENDIX B

Hillcrest Close	21
Huntsmead Close	37
Kennington Close	22
Launcelot Crescent	28
Llandegfedd Close	11
Lowfield Drive	64
Lucerne Drive	5
Lyric Way	52
Mayfair Drive	17
Mayhill Close	15
Merlin Close	25
Norwood	63
Oakridge	179
Ochr Y Coed	4
Orchard Castle	35
Pen Y Cefn	19
Pendragon Close	36
Percival Close	33
Pickwick Close	19
Pinecrest Drive	109
Ragnall Close	34
Rambler Close	13
Reigate Close	12
Rhiwlas	24
Roundel Close	21
Shaftesbury Close	14
Spring Grove	58





Stella Close	12	
Tansy Close	17	
The Acorns	6	
Thornhill Road	3	
Thornwood Close	17	
Tintagel Close	34	
Tristram Close	22	
Whiteacre Close	39	
Wigmore Close	8	
Windmill Close	6	
Woodlawn Way	84	
Woodruff Way	78	

STATISTICS	Current (2013)
Electorate	5,724